



Sea Defence Scheme



# **Environment Agency Battles With**



### The Sea At Pevensey

#### Who We Are

As the guardians of the environment with responsibility to protect land, air and water throughout England and Wales, the Environment Agency is planning the biggest ever sea defence project in Sussex, a multi-million pound scheme to protect Pevensey Bay.

The Environment Agency came into existence in April 1996 and combines the expertise of the previous National Rivers Authority (NRA), Her Majesty's Inspectorate of Pollution (HMIP) and the County Council Waste Regulation Authorities.

The Agency took over the responsibility for sea defences at Pevensey Bay from the National Rivers Authority - covering a 9 kilometre stretch of coastline between Eastbourne and Bexhill.



## Why Does Pevensey



**Need New** 



### Sea Defences?

When William the Conqueror first set foot on English soil at Pevensey in 1066, the castle was on a peninsula surrounded by the sea which at that time extended almost as far inland as the outskirts of Hailsham. The castle then had a harbour and even its own fishing fleet. Today the castle is over a mile from the sea as successive generations have drained the surrounding marshes and built new sea defences.

The nine kilometre long beach between Langney Point and Cooden provides the present defence against flooding from the sea. It protects a 50 square kilometre area including Pevensey Bay, Normans Bay, Langney, Westham and Pevensey itself. In this area there are:

- 2,000 properties
- Recreational areas
- Commercial sites
- Transport links the A259/A27 roads and the mainline railway between Eastbourne and Hastings
- Wetlands of international importance
- Two important nature reserves the Hooe Flats and Pevensey Levels

Today the sea defences are deteriorating faster than we can manage by regular maintenance. Although secure at present, if nothing is done the land will be reclaimed by the sea, causing extensive flooding and destruction to all the above.

# What We Are Doing



Constructing timber groynes

The Environment Agency is developing a £40 million sea defence scheme - the largest ever in Sussex. Work should begin in 1998 and could take eight years to complete. In the meantime the Agency will ensure that residents are protected from flooding by replacing shingle and maintaining beach groynes.

The scheme was developed after extensive investigation and appraisal of a range of options to secure the defences for the future.

The first part of the investigation involved over two years of comprehensive data collection including continuous measurement of wave heights at three locations. Analysis of these wave height records, together with the much longer record of wind speeds from the offshore Royal Sovereign lighthouse, enabled the long term wave climate to be calculated. Using this data a range of management options were evaluated in outline and together

with beach recharge the following structures were identified for further investigation.

- Timber groynes
- Timber groynes with rock T-heads
- Rock strongpoints
- Off-shore rock breakwaters



Shingle being pumped onto the shore

### About It

The off-shore breakwaters were quickly discounted on environmental grounds. The remaining three options were extensively modelled using both physical and mathematical methods. Hydraulics Research at Wallingford constructed a three dimensional basin model and a two dimensional flume model to study the coastal processes for all the options.

As a result the proposed scheme will comprise:

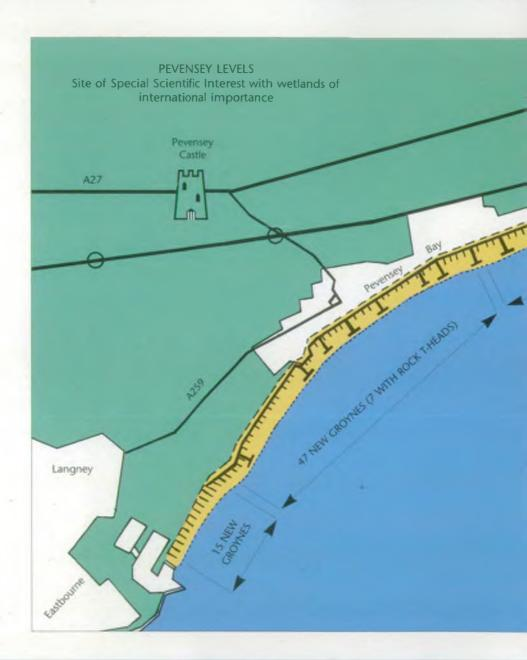
- Importing 1.8 million cubic metres of shingle to widen and extend the beach by 20 metres the length of an average swimming pool out to sea. Most of the shingle is likely to come from the English Channel.
- Replacing the existing groynes with 126 new timber groynes 70 metres apart.
- Constructing 23 two metre high rock T-head structures on the lower sandy foreshore at the end of timber groynes 300 metres apart. These will only be visible at low tide and will help restrict the movement of shingle.

We will ensure there is minimum impact on the environment by bringing in most of the shingle and rock by barges.




Testing the scheme

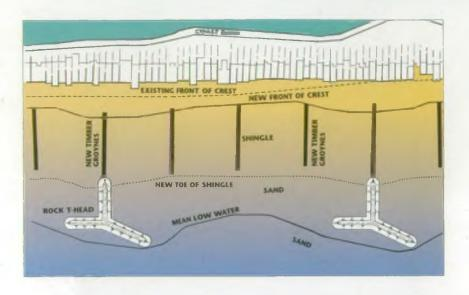
### **Overall**



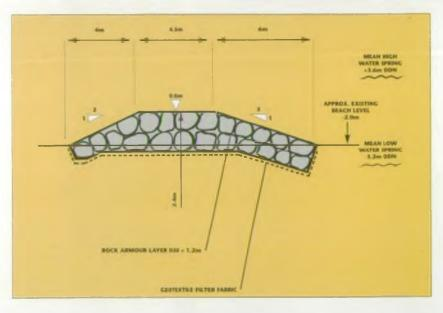
### **Scheme Plan**



### Typical Detail of Timber Groyne And Rock T-head Scheme



### Cross-section Through Seaward End Of Rock T-Head



## Funding The Scheme

The work will be carried out by the Environment Agency and funding will come from the Ministry of Agriculture, Fisheries and Food (MAFF) and



Side tipping barge delivering rocks

contributions from local authorities. All schemes have to be approved by MAFF and show that the cost of the works is less than the damage which may occur if the sea defences are not strengthened.

The works will be carried out in four or more stages with the first part starting at Cooden and then moving towards Langney Point. Existing sea defences will be maintained during the project's lifetime.

If you would like more information on the Environment Agency's Pevensey scheme please contact:

Peter Midgley Sussex Area Manager The Environment Agency Rivers House, Worthing West Sussex BN11 1TF

Tel: 01903 215835 Fax: 01903 215884



#### REGIONAL OFFICE

**Environment Agency** Guildbourne House Chatsworth Road Worthing West Sussex BN11 1LD Tel: 01903 832 000

Fax: 01903 821 832

#### HAMPSHIRE & ISLE OF WIGHT AREA

**Environment Agency** Sarum Court Sarum Road Winchester Hampshire SO22 5DP Tel: 01962 713 267

Fax: 01962 841 573

#### ISLE OF WIGHT

Tel: 01983 822 986 Fax: 01983 822 985

#### SUSSEX AREA

**Environment Agency** Rivers House 3 Liverpool Gardens Worthing West Sussex BN11 1TF Tel: 01903 215 835

Fax: 01903 215 884

#### KENT AREA

**Environment Agency** Orchard House **Endeavour Park** London Road West Malling Kent ME19 5SH Tel: 01732 875 587

Fax: 01732 875 057

Regional Headquarters

#### HAMPSHIRE & ISLE OF WIGHT AREA AREA Winchester SUSSEX Worthing AREA Area Administrative Boundaries Regional Boundary Area Office

If you think flood warnings are in force in your area call our 24-hour 'dial and listen' information line.

ENVIRONMENT AGENCY LOODCALL

0645 88

For general enquiries please call your local Environment Agency office. If you are unsure who to contact, or which is your local office, please call our general enquiry line.

ENVIRONMENT AGENCY GENERAL ENQUIRY LINE

0645 333

The 24-hour emergency hotline number for reporting all environmental incidents relating to air, land and water.

ENVIRONMENT AGENCY EMERGENCY HOTLINE

0800 80 70 60

